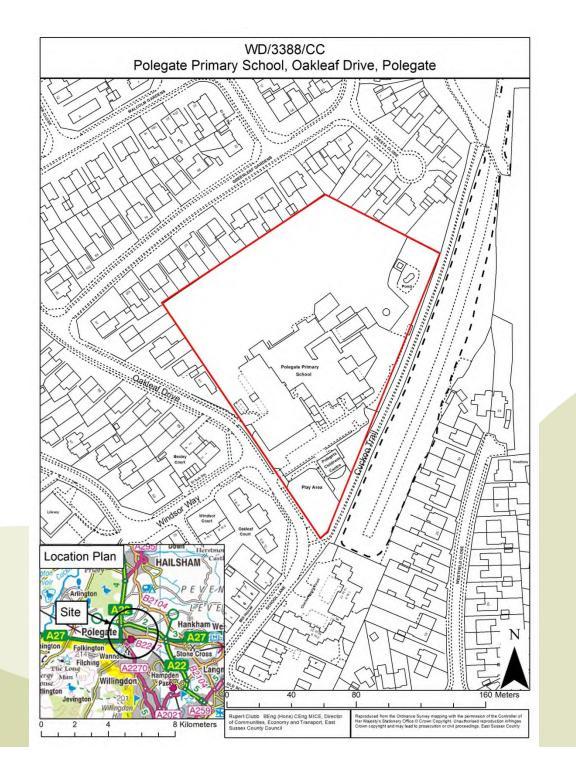
East Sussex County Council Planning Committee 23 May 2018



WD/3388/CC

Polegate Primary School, Oakleaf Drive, Polegate, BN26 6PT









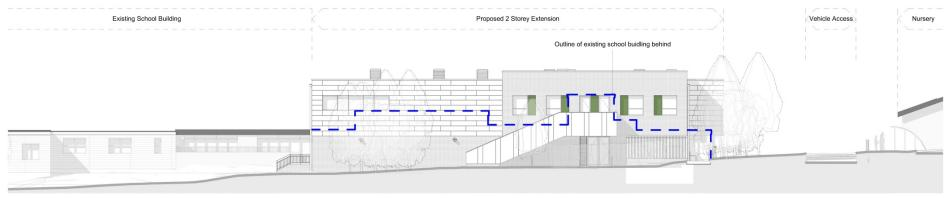









CDM 2015 Health & Safety Information
This information relates only to "Signigicant Hazards" identified on this drawling and is to be read in conjunction with the Designer's Risk Assessment Register.



1 Context Long Elevation



2 Context Short Elevation



6 GCS Architecture Limited. No dimensions to be scried from drawing except for the purposes of Planning Applications. The contractor should check all dimensions on side. It is the contractors responsibility to ensure compliance with Building Regularity.







View south towards School frontage on left. Junction of Oakleaf Drive with Windsor Way to centre right with flats in Oakleaf Court distant right (taken in mid May).













The current approach to the school is shared with the nursery (building to right) and segregated from staff parking.





View westwards across playing fields. Existing MUGA in middle distance to left and area for new MUGA to right. Note fall in land towards neighbours in Greenleaf Gardens distant right.





View northwards from inside school site towards 99 / 101 Greenleaf Gardens (centre). Existing MUGA to right with area for proposed MUGA beyond. School's boundary with residential neighbours in Oakleaf Drive to left.





Looking eastwards towards school across front playground. Part to be lost to proposed extension but new playground to be constructed in foreground and to left.





View towards school from front playground showing area for front extension. Existing hall (the higher building centre right) to be converted into additional teaching space.



WD/3388/CC

Polegate Primary School, Oakleaf Drive, Polegate, BN26 6PT

